Remote Sensing in Ecology and Conservation

Open Access



ORIGINAL RESEARCH

Ultrasonic monitoring to assess the impacts of forest conversion on Solomon Island bats

Tammy E. Davies^{1,2}, Filip Ruzicka³, Tyrone Lavery⁴, Charlotte L. Walters^{2,3} & Nathalie Pettorelli³

¹Department of Geography and Sustainable Development, University of St Andrews, St Andrews, Fife KY16 9AL, United Kingdom

Keywords

Biodiversity, cacao, conservation, echolocation, land-use change, Pacific

Correspondence

Tammy E. Davies, School of Environmental Studies, University of Victoria, PO Box 1700 STN CSC, Victoria, BC, Canada. Tel: +1 250 721 7354; Fax: +1 250 721 8985; E-mails: tedavies@uvic.ca and tedavies23@gmail.com

Funding Information

TED was supported by a Natural Environment Research Council studentship NE/I528642/1. Additional funding for fieldwork was provided by the Chester Zoo and Rufford Small Grants (11022-1).

Editor: Rob Williams Associate Editor: Graeme Buchanan

Received: 4 June 2015; Revised: 20 May 2016; Accepted: 24 May 2016

doi: 10.1002/rse2.19

Abstract

Paleotropical islands are experiencing extensive land-use change, yet little is known about how such changes are impacting wildlife in these biodiversity hotspots. To address this knowledge gap, we characterized bat responses to forest conversion in a biodiverse, human-threatened coastal rainforest habitat on Makira, Solomon Islands. We analysed ~200 h of acoustic recordings from echolocating bats in the four dominant types of land use on Makira: intact forest, secondary forest, food gardens and cacao plantations. Bat calls were identified to the species level using a supervised classification model (where labelled data are used to train the system). We examined relative activity levels and morphological traits across habitats. Relative activity levels were highest in intermediately disturbed habitats and lowest in the most heavily disturbed habitat, although these differences were not significant. There were significant differences in the mean forearm length of bat assemblages across habitats, with the highest mean forearm length found in the most open habitat (Cacao). Overall, our study constitutes the first detailed exploration of anthropogenic effects on mammalian diversity in the Solomon Islands and includes the first acoustic and morphological information for many bat species in Melanesia. We use our experience to discuss the challenges of acoustic monitoring in such a remote and poorly studied region.

Introduction

Tropical rainforests are Earth's most diverse ecosystem, harbouring more than half of all known species (Myers et al. 2000). They are also one of the most threatened habitats, at the frontier of agricultural expansion and increasing human influence (Laurance 1999; Bradshaw et al. 2009). Anthropogenic land-use change is a major driver of the current biodiversity decline (de Lima et al. 2012). With only 7.7% of the global forest area within strictly protected areas (Schmitt et al. 2008), there is

growing recognition of the importance of understanding biodiversity responses to land-use change to inform management decisions.

There remains limited understanding of the impacts of anthropogenic land-use change on biodiversity, particularly for tropical islands. Yet tropical islands contain a disproportionate high number of endemic species and are also experiencing higher annual rates of deforestation than continental areas (Achard et al. 2002). This lack of data is a concern because understanding how species respond to changes in land use and the degree to which

²Institute of Zoology, Zoological Society of London, Regent's Park, London NW1 4RY, United Kingdom

³Department of Genetics Evolution and Environment, Faculty of Life Sciences, University College London, Gower Street, London WC1E 6BT, United Kingdom

⁴School of Biological Sciences, The University of Queensland, Brisbane, Queensland 4072, Australia

tropical forest organisms can persist in human-dominated landscapes can improve decision making for environmental management (Flynn et al. 2009; Gardner et al. 2010). To address this shortcoming, we assess the relative levels of biodiversity along a gradient of land use across four habitats: intact forest, secondary forest, subsistence gardens and cacao plantations (Theobroma cacao), using a case study from Makira, Solomon Islands. The Solomon Islands, located in the south-west Pacific, present an ideal study site because they are of global importance to biodiversity, being part of the East Melanesian Islands biodiversity hotspot (Myers et al. 2000). The Solomon Islands also contain one of the last remaining tracts of undisturbed coastal tropical rainforest (Bayliss-Smith et al. 2003); yet Makira, like the rest of the Solomon archipelago, is undergoing rapid land-use change. Our assessment focuses on echolocating bats. Bats are an important component of mammalian biodiversity, comprising one fifth of all mammal species globally (Simmons 2005), and 64% of the total mammal fauna across the south Pacific region (Flannery 1995). Bats are taxonomically and functionally diverse, often abundant, global in distribution and provide key ecosystem services, including pollination, seed dispersal and regulation of pests (Jones et al. 2009). Bats are also sensitive to human-induced changes to ecosystems, including agricultural intensification (Wickramasinghe et al. 2003), urbanization (Loeb et al. 2009) and deforestation and fragmentation (e.g. Estrada et al. 1993; Kunz et al. 2007; Vleut et al. 2012). Consequently, bats are generally considered an excellent indicator taxa of habitat disturbance at the community level (e.g. Wickramasinghe et al. 2003; Kalcounis-Rueppell et al. 2007; Jones et al. 2009). The use of bats as an indicator is also facilitated by their echolocation calls, which can be detected using ultrasonic monitoring. Typically, these calls do not overlap with other taxa and most bat species have evolved speciesspecific echolocation calls (Jones and Teeling 2006); passive acoustic methods are thus an excellent tool for monibats. Passive acoustic methods have demonstrated convincing advantages over traditional capture techniques as they are non-invasive, allow large automatic sampling and can provide large temporal and spatial datasets (Leeney et al. 2011; Britzke et al. 2013). However, bat calls show great intra-species variation caused by factors such as habitat, geography, sex and age, which can complicate species identification (Obrist 1995; Murray et al. 2001). The development and application of automated identification tools are increasing and associated with high classification accuracy (e.g. see Kaewtip et al. 2013; Stathopoulos et al. 2014); consequently, the use of acoustic monitoring of bats has been proposed as a fast, efficient method to generate a global bat biodiversity indicator (Jones et al. 2011).

We formulate two hypotheses regarding bat responses to land-use change. First, we expect that intact and secondary forests will exhibit similar bat activity levels, as previous studies have shown that bat diversity remains high across forest successional stages (Presley et al. 2008; de la Peña-Cuéllar et al. 2012). Reasons for this include high food availability, high level of habitat heterogeneity and low risk of predation in these habitats (Estrada et al. 2004). However, we expect bat activity to be lower in cacao plantations because monocultures tend to be bat-poor (Estrada et al. 1993; Harvey and Villalobos 2007; Fukuda et al. 2009; Phommexay et al. 2011). Because food gardens have higher plant diversity than cacao plantations, but more open canopies than forest areas, we hypothesize that gardens will exhibit intermediate bat activity levels.

Second, we hypothesize that the impacts of land-use change will result in responses based on species-specific morphological traits (i.e. forearm length, wing length, aspect ratio). Species-specific differences in wing morphology affect flight speed and manoeuvrability and subsequently the foraging ecology of bats (Norberg and Rayner 1987). Bats that forage in more open habitats tend to have long wings with a high aspect ratio; they can fly faster and for longer distances, but have reduced manoeuvrability (Norberg and Rayner 1987). Conversely, bats that forage in more cluttered habitats tend to have short wings with low aspect ratios, they fly slowly and have high manoeuvrability that allows them to forage in dense vegetation (Vaughan 1970). Such morphological features may bias bat species' activity towards different habitat types (Threlfall et al. 2011) and may also determine species' adaptability to landuse change (Jung and Threlfall 2016).

In addition to testing these hypotheses, our study supplements the limited literature for bat acoustics in the Paleotropics (Phommexay et al. 2011) and provides the first acoustic characterizations and morphological data of bat species common and/or endemic for a data-deficient region of the Solomon Islands. Through this study we also document some of the challenges of using ultrasonic bat detection in a remote and poorly studied region, which are common features of many conservation priority areas; we hope this work will help guide future assessments in similar challenging regions.

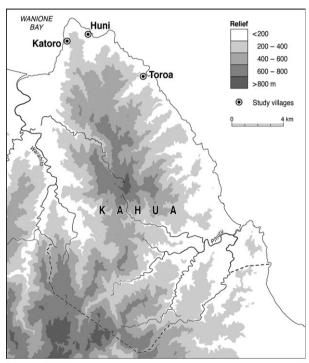
Materials and Methods

Study area

Field work for this study was focussed in the Kahua region (162°0′–162°15′ E, 10°25′–10°40′ S) of Makira Island (formerly San Cristobal) (Fig. 1). Makira has an area of 3191 km² and consists of a narrow coastal plain leading up to undulating hills with steep forested central

ridges, with elevations of up to 1200 m (Allen et al. 2006). It has a wet tropical climate characterized by high humidity, with very little annual variation and almost no seasonality (Danielsen et al. 2010; Fasi et al. 2013). Makira contains a total of 17 bat species (from 10 families), of which 10 are echolocating species (Flannery 1995; Lavery et al. 2016).

The Kahua region has *c*. 4500 inhabitants across 42 mostly coastal communities. Local livelihoods depend on subsistence agricultural production, focusing on swidden (shifting) cultivation (Mertz et al. 2012), with lands rotated



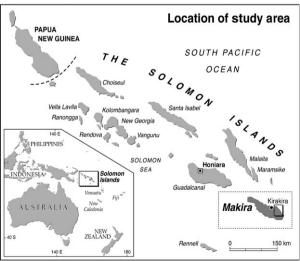


Figure 1. Location of Kahua study area on Makira, Solomon Islands.

between cultivation ('garden') and fallow. The Kahua region is one of the only areas on the island not to have any commercial logging licenses (past or present; Pauku 2009), and because logging companies are interested mainly in flat, lowland areas, the steep terrain of the Kahua region could be considered a relatively safe sanctuary for biodiversity. However, decreases in primary productivity have been detected in Kahua, suggesting environmental change at a landscape scale (Garonna et al. 2009). One of the most noticeable changes within the Kahua region is the proliferation of cacao plantations (Davies et al. 2015). Cacao was first introduced to the Solomon Islands in 1950s, with smallholder plantations expanding in the late 1970s; presently, national policies and external aid continue to promote smallholder production of cacao throughout the Solomon Islands (Hivu 2013). These land-use practices have created a mosaic of intact forest, garden and secondary regrowth habitats (see Bayliss-Smith et al. 2003), with useful trees, such as fruit and nut trees, preserved throughout the landscape (Mertz et al. 2012). There are four main habitat types that can be broadly distinguished across the Kahua region with varying land-use intensity; these can be characterized as follows:

- 1 Intact forest: closed canopy (30–45 m high), comprising large, hardwood trees, including those of higher quality timber (*Pometia pinnata*, *Vitex cofassus*, *Pterocarpus indicus*, *Calophyllum vitiense*), with dense understory vegetation including thickets of smaller trees, rattan palms (*Calamus* spp.), *Stenochlaena* ferns and *Selaginella* mosses. Anthropogenic disturbance is a ubiquitous feature of the forests of the Solomon Islands (Bayliss-Smith et al. 2003), as such no forest in this region can be considered 'primary' in its truest sense. We therefore use intact forest to refer to the lowland, evergreen tropical rainforest (0–500 m asl) with historical, but presently limited human disturbance.
- 2 Secondary forest: non-continuous canopy, although crowns can be in close proximity to one another, mainly composed of small fast growing, pioneer species (including *Macaranga* spp., *Ficus* spp. and *Hibiscus tiliaceus*) interspersed with larger trees, including Ngali nut *Canarium indicum*, breadfruit *Artocarpus altilis*, coconut *Cocos nucifera* and sago palm *Metroxylon salomonense*. This habitat is often used intensively by local communities for the collection of firewood, timber and wild plants.
- 3 Garden: an open canopy above food crops such as yam (*Dioscorea* spp.), taro *Colocasia esculenta*, sweet potato *Ipomoea batatas* and slippery cabbage *Abelmoschus manihot*, as well as various protected or deliberately planted herbaceous and tree species, such as coconut palms, banana cultivars (*Musa* cultivars), sago palm, betel-nut palm *Areca catechu*, nut trees (e.g. *Canarium*

spp., Barringtonia edulis, Inocarpus fagifer) and fruit trees (Ficus spp., A. altilis, Mangifera indica, Carica papaya). Garden is the Melanesian term for land used for small-scale agriculture (see Mertz et al. 2012), such areas are often located beyond the immediate vicinity of dwellings and are not strictly 'home gardens' as defined elsewhere in the world.

4 Cacao: smallholder plantations of the cacao tree *T. cacao* which typically grows 4–8 m high. Cacao trees are planted close together resulting in a low closed canopy. There is no understory because it is regularly cleared. The cacao plantation is often interspersed with coconut trees and occasionally lone large trees such as breadfruit *A. altilis* and Malay apple *Syzygium malaccense*, but with almost no shade cover.

Acoustic monitoring

Ultrasonic monitoring of bats was conducted from February to July 2012 using the fixed location ultrasonic recorder SM2BAT 384 kHz and omnidirectional SMX-US microphone (Wildlife Acoustics, www.wildlifeacoustics.com). The SM2BAT is a 16-bit full spectrum recorder, which preserves the amplitude and harmonic details of the original bat signal. It was programmed to record continuously from sunset until sunrise, relative to local times. The detector was attached to a tree at a height of at least 1.5 m, with the microphone slightly pointing down to protect it from rain damage. The detector was positioned at different sites within each of the four habitat types (i.e. each sampling night was at a different location), rather than repeated sampling at one site (following Gorresen et al. 2008). Topographically, the placement of the detector was between 20 m and 500 m above sea level (e.g. within lowland forest) to avoid habitat changes associated with higher altitudes. Positioning the SM2BAT was constrained by the rugged terrain and the nature of the landuse mosaic across the study site, but care was taken to position the SM2BAT as widely as possible to increase independence of sampling (at least 1 km from the nearest recording site). Makira experiences limited seasonal variability and so there were no significant seasonal changes during the sampling period, and sampling was only conducted in appropriate weather conditions (e.g. the detector was not deployed during heavy rain and/or high wind). The files were saved in the lossless compressed format.wac and then transformed into the format.wav with the software WAC to WAV Converter Utility.

Capture methods

Bats were captured using a combination of mist nets $(12 \times 2.8 \text{ m}, 38 \text{ mm black nylon mesh} - \text{M}. \text{Nakamori})$

and Co. Ltd, Yokkaichi, Japan) and harp traps (Austbat, 1055 Bullumwaal Rd, Mt Taylor, VIC 3875). Echolocation calls from captured individuals were recorded using an Anabat[™] Walkabout unit with full spectrum recording hardware (Titley Scientific, Brisbane, Oueensland, Australia). Constant frequency calling Hipposiderid species were held c. 30 cm from the microphone for recording. This minimizes the impact of Doppler compensation of the constant frequency component of the calls (Leary and Pennay 2011). Reference calls from frequency-modulating species were captured by directing the recorder towards free-flying bats that had been released at the point of capture. Wing measurements and aspect ratios were recorded from captured bats by the authors with hand-held callipers to the nearest 0.01 mm. Wing lengths were measured from shoulder to tip of one outstretched wing. Aspect ratios were calculated using the methods of Blood and McFarlane (1988). This method calculates wing area by representing the chiropteran wing in two parts: the plagiopatagium represented as a simple rectangle bounded by the forearm (FA) and fifth digit (D5) and chriopatagium represented as a simple triangle with a base the length of the fifth digit (D5) and a height the length of the third digit (D3). The area of one wing (WA) is thus represented by the equation: $WA = (FA \times D5) + 0.5$ $(D5 \times D3)$.

Ethics statement

All methods used in this study were approved by the relevant host institutions review committees, and the appropriate research permits were obtained from the Solomon Islands government prior to data collection.

Data analyses

We visualized all sound recordings on a spectrogram included in BatSound v3.31 software (Pettersson Elektronik, AB, Uppsala, Sweden) (sample rate 384 kHz, FFT-size 512, Hanning window). Files containing no bat calls or noise were readily identifiable and were manually discarded. Any ambiguous calls were excluded from statistical analyses. Among files containing bat calls, we selected only discrete sequences of search-phase calls where fewer than two bats (or bat species) were present in a file, in order to maximize sequence independence (Gannon and Sherwin 2004). We used SonoBat v3.0 software (Szewczak, Arcata, CA) to quantify a variety of acoustic parameters from each call pulse utilizing the 'Sonobatch' feature to circumvent manual bias during the SonoBat selection process. We conducted visual comparisons previous descriptions and reference calls from Makira.

For all statistical analyses, we selected the highest quality call (defined by a high signal-to-noise ratio, as computed by SonoBat) from each sequence to represent one bat pass. We used a multinomial probit regression model with Gaussian process prior, which is a state of the art discriminative classification model achieving good generalization capabilities with moderate to low numbers of training data (see Stathopoulos et al. 2014, for further information on this method). We had a limited number of labelled calls (calls for which the bat had been identified through capture methods) for seven species (unpubl. data). Overall classification was good in the labelled dataset with a 92% cross validated accuracy (see Fig. S1). Species classification is probabilistic, and therefore with seven species it is possible that a call can be classified to a particular species with a threshold of 15%. To prevent ambiguous classification, we applied a threshold of 50% to the unlabelled call probabilities to classify calls to species level. We also examined the effect of different thresholds on the percentage of calls classified (see Fig. S2); increasing the threshold introduces a trade-off between maximizing correct classifications and minimizing the number of unclassified calls (Walters et al. 2012). Using the >50% threshold we were able to classify 52% of the unlabelled calls and deemed this an appropriate threshold based on number of calls classified and robust identification. This approach was able to reliably classify five of the seven species: Aselliscus tricuspi-Hipposideros demissus, Miniopterus Miniopterus australis and Myotis moluccarum. However, the call probabilities were too low to classify the other two species (Miniopterus oceanensis and Hipposideros cervinus). In addition, visual comparisons of call profiles within our dataset with previous descriptions and reference calls from Makira found apparent correspondence with two additional species: M. oceanensis and Mosia nigrescens. However, the quantitative approach to the identification of echolocation calls offers consistent and repeatable classification of unknown calls (Redgwell et al. 2009) and therefore we only note the information from visual inspection here for interest given our focus on a data-poor area.

To test our hypotheses regarding bat responses to habitat conversion, we used activity levels (bat passes per night) using the combined species data (including unclassified species). Although commonly used, we emphasize that activity level is only an approximation of true abundance (Walsh et al. 2004). There is a lack of published information about the ecology of Solomon Island bats and so we used three morphological traits: (1) forearm length, (2) wing length, (3) aspect ratio, which we recorded from captured species (see Table 1). To assess any differences between habitats we used the classified species dataset and used Kruskal-Wallis tests, because they do not require data to be normally distributed. All analyses were conducted using R (version 3.2.2; R Core Team 2013). Because of the low total number of bat species found on Makira, we elected not to produce or interpret estimates of true species richness in each habitat, though we note them for information. We note that there are inherent limitations to acoustic monitoring data, including unequal detectability across species, which should be considered when interpreting the results. For example, species with loud calls are more likely to be recorded than slow-flying species with soft calls. Activity levels therefore cannot be compared between bat species (Hanspach et al. 2012). However, a key objective of our study was to compare relative patterns across the different habitats, rather than absolute activity levels between different species.

Results

We recorded a total of 1925 bat passes over 16 days (190 h of recording) across all four habitats. This translates to 11.23 (\pm 1.15 SD) mean recording hours per night [cacao: 11.98 (\pm 0.31 SD) h; garden: 10.44 (\pm 1.57 SD) h; secondary forest: 10.98 (\pm 1.01 SD) h; intact forest: 11.60 (\pm 1.14 SD) h].

We recorded the highest activity levels in gardens with 276.1 (\pm 473 SD) mean bat passes per night, followed by

Table 1. Scientific names and morphological traits of all species considered in the analyses.

Species	Sample number	Forearm length (mm)	Wing length (mm)	Aspect Ratio	IUCN RedList	Endemic
Aselliscus tricuspidatus	1	38.98	88.14	5.63	LC	
Hipposideros demissus	5	66.96 (±0.78)	160.26 (±3.79)	5.88 (±0.30)	VU	Makira
Miniopterus australis	7	38.88 (±1.94)	120.31 (±4.56)	8.69 (±0.36)	LC	
Miniopterus tristis	3	49.07 (±0.50)	151.93 (±1.56)	8.75 (±0.27)	LC	
Myotis moluccarum	1	40.58	116.15	6.54	LC	

Mean values (±SD) for forearm length, wing length and aspect ratio (squared wing span divided by wing area) are noted from all captured bat species. IUCN category and endemism information is from IUCN RedList (VU, vulnerable; LC, least concern). Note the taxonomy for *Miniopterus* spp. is poorly understood and subject to change.

secondary forest with 212.8 (± 410 SD) mean bat passes per night, and low levels in both intact forest with 56.3 (± 90 SD) and cacao plantations with 31.9 (± 38 SD) mean bat passes per night (Table 2, Fig. 2). However, the variation between sampling nights within a given habitat was high, with large standard deviations and higher mean bat passes per night than median bat passes per night in all disturbed habitats, suggesting an important effect of few extreme sampling nights on mean activity levels (Table 2). Overall, bat activity between all four habitats did not differ significantly (H = 3.78, P = 0.29, Fig. 2).

Using a 50% threshold we were able to identify 52% of the calls to species level. From this subset, M. australis was the most commonly identified species (77.5%) and was the only species to be recorded in all habitats (Table 2). Using mean bat passes per night as a measure of activity level, M. australis was the most common species recorded in all habitats except cacao plantations. Miniopterus tristis was the second most commonly recorded species (21%) and was found in all habitats except intact forest, with a higher relative abundance in cacao plantations (where it was the most common species) and gardens, with a low activity level recorded in secondary forest. Aselliscus tricuspidatus, H. demissus and My. moluccarum were all recorded in low numbers. The highest activity levels for both As. tricuspidatus and My. moluccarum were found in intact forest, and neither of these species were detected in the most heavily disturbed habitat cacao plantations. The endemic species H. demissus was only recorded in

secondary forest and cacao plantation habitats, with higher relative activity levels in cacao areas. *Myotis moluccarum* was recorded in low numbers in both intact forest and garden habitats (Table 2). The identification of *My. moluccarum* on Makira represents a range expansion for this species, as it has not previously been recorded on this island, but is known to occur on neighbouring islands (Flannery 1995). *Hipposideros demissus* was the only endemic species recorded, the remainder of the species have ranges that extend well beyond the Solomon Islands into New Guinea and Southeast Asia.

As land-use intensity increased, the mean forearm length was found to increase, with the highest mean

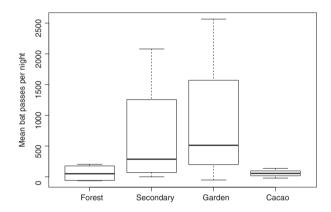


Figure 2. Activity levels (mean bat passes per night) for all bats (includes unidentified species) in each habitat type.

Table 2. Detailed information on bat species assemblages for each habitat.

Habitat	Identified species number	Total count of bat passes	Mean bat passes/night (±SD)	Species assemblage		
				Species	Species percentage	Median passes/night
Intact forest	3	563	56.3 (±90)	australis	10.66	6.5
				moluccarum	0.89	0
				tricuspidatus	3.20	4
				unidentified	85.26	98
Secondary forest	4	2979	212.8 (±410)	australis	62.71	169
				demissus	0.20	0.5
				tricuspidatus	0.17	0
				tristis	1.95	14
				unidentified	34.98	182
Garden	4	3865	276.1 (±473)	australis	28.90	262
				moluccarum	0.03	0
				tricuspidatus	0.13	0
				tristis	18.11	39.5
				unidentified	52.83	128
Cocoa	3	415	31.9 (±38)	australis	18.07	11
				demissus	5.30	6.5
				tristis	20.48	0.5
				unidentified	56.14	40.5

forearm length found in cacao habitat. The forearm length across all habitats was significantly different $(H=8.18,\,P=0.04,\,\mathrm{Fig.}\,3)$. Post hoc tests did not reveal any significant pairwise comparisons at P=0.05, but there was a significant comparison between cacao and intact forest at P=0.1. The mean wing length of bats was also noted to increase as land-use intensity increased (Fig. 4), but no significant relationships were found for mean wing length or aspect ratio (see Figure S4).

Discussion

Land-use change and bat assemblages in Makira

We found differences in the morphological traits of across habitats, with the largest mean forearm length recorded in cacao plantations, the most heavily disturbed habitat. Although we did not find overall activity levels to differ

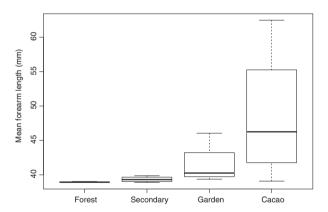


Figure 3. Mean forearm length for all bats identified to species level in each habitat type.

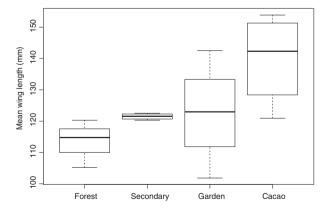


Figure 4. Mean wing length for all bats identified to species level in each habitat type.

significantly between habitats, our results provide some evidence that moderately disturbed habitats do not negatively impact bat assemblages on Makira, Solomon Islands.

The highest mean activity levels were found in the intermediately disturbed habitats of secondary forest and gardens, with the lowest activity levels recorded in cacao plantations, and although not statistically significant in this study, these findings are congruous to similar studies in Neotropical forests (Estrada et al. 1993; Medellín et al. 2000; Williams-Guillén and Perfecto 2011). The differences in activity levels are likely to be influenced by food availability, with the moderately disturbed habitats (secondary forest and garden) influenced by the high plant diversity and associated high insect abundance, which provide favourable foraging opportunities for bats (Klein et al. 2002). Whereas cacao plantations have been found to contain reduced arthropod diversity (Perfecto and Snelling 1995; Perfecto et al. 1997; Watt et al. 1997) and thus a reduced diversity of available food resources, relative to intact forest and agroforestry systems (Castro-Luna and Galindo-González 2012; Garcia-Morales et al. 2013). Note, this is in contrast to studies in shade cocoa agroforests, which are structurally complex habitats, that have found these areas to support similar levels of bat species richness to forests (Harvey and Villalobos 2007). Given the insectivorous diet of most echolocating bats (Fenton 1982), monocultures, such as cacao plantations are likely to make poor habitats for Paleotropical bats (Fukuda et al. 2009; Phommexay et al. 2011). In addition, cacao plantations on Makira are relatively open habitats, which also poses an increased predation risk for bats (i.e. from hawks and owls; Russo et al. 2007).

The morphological features of bats may determine the species' adaptability to land-use change (Jung and Threlfall 2016). We found the largest mean forearm length in cacao, the most open habitat. Long forearm lengths aid in attaining greater speeds (Norberg and Rayner 1987) and may enable species with this trait (e.g. H. demissus and M. tristis) to commute larger distances between roosting sites and feeding areas (Jung and Kalko 2011), helping them to utilize and persist in more open habitats, such as cacao plantations. As land-use intensity increases, landscapes typically become more simplified and this transition favours fast-flying, mobile species over smaller, less mobile species (e.g. As. tricuspidatus); this trend has been found in recent empirical studies (e.g. Jung and Kalko 2011; Hanspach et al. 2012). Focusing on morphological traits is likely to provide additional insights into the impacts of land-use change on bat assemblages, and consequently ecosystem function because species' traits determine their contribution to ecosystem processes (Newbold et al. 2013).

The non-significant variation in total activity between different land uses in our study could be because echolocating bats use habitats indiscriminately, but could also be a consequence of our small sample size. Skalak et al. (2012) found 'common' species were detected over 2-5 nights on average, but that longer sample periods (>45 nights) were necessary to detect 'rare' species (Skalak et al. 2012). Furthermore, bats on Makira are predominantly cave-roosting (Flannery 1995) and so the proximity to cave roosts (which was unknown) could account for the variation in activity levels between sampling night and be causing high inter-habitat variation and non-significant results. Also, the lunar cycle may have influenced the activity levels of bats in this study through a phenomenon known as lunar phobia (Saldaña-Vázquez and Munguía-Rosas 2013).

Acoustic recordings have increasingly been used as a means of monitoring bats and other mammals for over a decade (Blumstein et al. 2011). A strength of acoustic methods is that they capture a more complete and less biased sample of a given area's acoustic biodiversity than traditional capture methods (MacSwiney et al. 2008). In our recordings, all but two species of echolocating bat known to Makira were detected (using machine learning and visual identification methods). This included Mo. nigrescens and the previously unrecorded My. moluccarum. The only species caught by trapping methods which remained undetected in our data was H. cervinus. Thus, acoustic methods have the potential to produce high inventory completeness, confirming their appropriateness for detecting many species. Higher frequency echolocation calls attenuate quickly so tend to be under-represented in acoustic monitoring (Wordley et al. 2014) and we note that overall Hipposiderids were rarely detected in our recordings. On Makira, intact forests are extremely dense, cluttered environments and detectability is likely to be poor in this habitat resulting in artificially low activity levels, further compounding the detection of Hipposiderid calls. Aselliscus tricuspidatus was found to have higher activity levels in intact forest than in other modified habitats. Personal field observations have also noted that another Hipposiderid (H. cervinus) is restricted to intact forest, and it is likely that the remaining undetected Hipposiderid species known to Makira (Hipposideros calcaratus) would be found in intact forest (Flannery 1995).

Our discriminative classification model approach was good (92% cross validated accuracy in the labelled dataset). However, there was large variability in the results which reduced the classification accuracy for some species, including *M. oceanensis*, which we were ultimately unable to identify in our dataset using >50% threshold. Such problems could be overcome by having more folds in the analysis (i.e. repeating the experiment many times)

or through having more data for each species. However, both of these approaches require significant amounts of labelled data, which were unavailable to us.

Acoustic monitoring in a remote and poorly studied region: challenges and future application

Many tropical areas lack even basic information on the abundance of different bat species, their distribution and habitat requirements (Wordley et al. 2014). Inventorying and characterizing such understudied biodiversity hotspots, in terms of species composition and diversity evaluation is essential in order to develop appropriate conservation priorities and management plans. In this respect, inventory methods need to be enhanced and speeded up by a variety of approaches. Passive acoustic methods have demonstrated convincing advantages as they are non-invasive, allow large automatic sampling and can be simultaneously used on several taxa, and provide very large and temporal and spatial datasets (Acevedo and Villanueva-Rivera 2006; Gasc et al. 2013). Using these datasets to identify genus or species level in poorly studied regions can pose a large challenge because identification processes require an established and comprehensive call reference library, which is often lacking. This poses the largest challenge to maximizing the utility of acoustic methods for assessing and monitoring bat populations in poorly studied areas. In many ways, Makira represented an easy test case for the use of acoustic methods in a challenging environment because there are a limited number of echolocating bats (10), far less than in continental forest areas [e.g. studies in Mexico had 21 species (Stathopoulos et al. 2014) and Western Ghats had 15 species (Wordley et al. 2014)]. The low number of bat species also facilitated the use of state-of-the-art machine learning methods to identify species, and approach that has been shown to have a high classification accuracy (Stathopoulos et al. 2014). However, the practicalities of using ultrasonic monitoring in tropical environments are poorly documented, and the reality of the challenging working conditions pose a hurdle to expanding the use of ultrasonic monitoring in these areas, and indeed is likely part of the reason that these regions remain poorly studied and data deficient. In order to facilitate the utility of ultrasonic monitoring in remote, tropical forest environments we document some of the following challenges experienced during this study to aid future conservation efforts.

Placement of detector

Tropical forest environments are typically cluttered environments, this poses a challenge to the placement of an

ultrasonic recorder as it needs to be in a location that is representative of the habitat, while also maximizing the chances of detection (e.g. not too hidden by vines or other vegetation). In addition, more open and humanintensive habitats (e.g. subsistence gardens, cacao plantations) mean the detector is visible to local people, which increases the risk of disturbance, damage or theft. In Kahua, our study was conducted with a high level of community engagement, including employment of local people and regular community workshops to explain our study, results and importance. These workshops were conducted using a participatory approach, providing a more neutral platform for community members to raise any issues or concerns they might have had regarding our study or approach. The majority of land in Melanesia is customary-owned, and therefore permission from local landholders was sought before accessing any areas.

As with most areas of tropical forest, Makira experiences high rainfall with up to 8 m reported in higher elevations (Allen et al. 2006). We did not deploy the detector during nights of heavy rain to avoid damage to the sensitive microphone. However, there were many nights of torrential rain and so this constrained sampling more than we envisioned.

Powering the detector

We used rechargeable batteries to power the SM2BAT. We used two sets of batteries, which we rotated and usually were initially sufficient to power the detector for 2 weeks. Humidity is consistently high in the Solomon Islands, which is known to be destructive to battery life; batteries were stored in dry bags when not in use, but they still became rusty and noticeably lost charge towards the end of the season to the point where one battery set lasted for just one night of recording.

Data storage

We used 32GB SD cards in the SM2BAT and regularly downloaded data from the SD cards to a robust external hard drive. Internet is available in provincial capital Kirakira, but not at sufficient bandwidth to be able to upload data to online storage.

Overall, we found ultrasonic monitoring to be a useful tool for assessing the impacts of land conversion on bat assemblages, but that the robustness of our study was compromised by difficult working conditions and lack of a comprehensive call library. In order to improve the applicability of ultrasonic monitoring to conservation assessments and long-term monitoring programmes, recording more echolocation calls from across the tropics and particularly for data-deficient areas is a crucial next

step. In order to maximize this, multiple detectors with solar chargers would be an appropriate and more efficient, but inherently more expensive, approach.

Acknowledgments

We gratefully acknowledge all our field assistants (J. Ta'ata, F. Wagoa, R. Tarohania, N. Haga, B. Wa'apa and M. Haga) and the Kahua Association for their guidance and support. We are also indebted to all Kahuan communities that allowed access to their land. Thanks are extended to the Solomon Islands Ministry of Education and Makira-Ulawa provincial authorities for permitting this research. We thank Vassilios Stathopoulos for help with the analysis and Kate Jones for advice on the approach. TED was supported by a Natural Environment Research Council studentship NE/I528642/1. Additional funding for fieldwork was provided by the Chester Zoo and Rufford Small Grants (11022-1). We thank three anonymous reviewers for their insightful comments that improved the paper.

Data Accessibility

Data will be hosted in the EchoBank bat call archive, a bat call reference library hosted by the Zoological Society of London, UK.

Conflict of Interest

The authors declare no conflict of interest.

References

Acevedo, M. A., and L. J. Villanueva-Rivera. 2006. Using automated digital recording systems as effective tools for the monitoring of birds and amphibians. *Wildl. Soc. Bull.* **34**, 211–214.

Achard, F., H. D. Eva, H.-J. Stibig, P. Mayaux, J. Gallego, T. Richards, et al. 2002. Determination of deforestation rates of the world's humid tropical forests. *Science* 297, 999–1002.

Allen, M.G., R. M. Bourke, B. R. Evans, E. Iramu, R. K. Maemouri, B. F. Mullen, et al. 2006. Solomon Islands Smallholder Agriculture Study: Volume 4 Provincial Reports. AusAID, Canberra, Australia.

Bayliss-Smith, T., E. Hviding, and T. Whitmore. 2003. Rainforest composition and histories of human disturbance in Solomon Islands. *Ambio* **32**, 346–352.

Blood, B. R., and D. A. McFarlane. 1988. A new method for calculating the wing area of bats. *Mammalia* **52**, 600–603.

Blumstein, D. T., D. J. Mennill, P. Clemins, L. Girod, K. Yao, G. Patricelli, et al. 2011. Acoustic monitoring in terrestrial environments using microphone arrays: applications, technological considerations and prospectus. *J. Appl. Ecol.* **48**, 758–767.

- Bradshaw, C. J., N. S. Sodhi, and B. W. Brook. 2009. Tropical turmoil: a biodiversity tragedy in progress. *Front. Ecol. Environ.* **7**, 79–87.
- Britzke, E., E. Gillam, and K. Murray. 2013. Current state of understanding of ultrasonic detectors for the study of bat ecology. *Acta Theriol.* **58**, 109–117.
- Castro-Luna, A. A., and J. Galindo-González. 2012. Enriching agroecosystems with fruit-producing tree species favors the abundance and richness of frugivorous and nectarivorous bats in Veracruz, Mexico. *Mamm. Biol.* 77, 32–40.
- Danielsen, F., C. E. Filardi, K. A. Jønsson, V. Kohaia, N. Krabbe, J. B. Kristensen, et al. 2010. Endemic avifaunal biodiversity and tropical forest loss in Makira, a mountainous Pacific island. Singap. J. Trop. Geogr. 31, 100–114.
- Davies, T. E., R. H. Clarke, J. G. Ewen, I. R. A. Fazey, N. Pettorelli, and W. Cresswell. 2015. The effects of land-use change on the endemic avifauna of Makira, Solomon Islands: endemics avoid monoculture. *Emu* 115, 199–213.
- Estrada, A., R. Coates-Estrada, and D. Meritt. 1993. Bat species richness and abundance in tropical rain forest fragments and in agricultural habitats at Los Tuxtlas, Mexico. *Ecography* **16**, 309–318.
- Estrada, A., C. Jiménez, A. Rivera, and E. Fuentes. 2004. General bat activity measured with an ultrasound detector in a fragmented tropical landscape in Los Tuxtlas, Mexico. *Anim. Biodivers. Conserv.* 27, 5–13.
- Fasi, J., G. Brodie, and C. Vanderwoude. 2013. Increases in crop pests caused by *Wasmannia auropunctata* in Solomon Islands subsistence gardens. *J. Appl. Entomol.* **137**, 580–588.
- Fenton, M. B. 1982. Echolocation, insect hearing and feeding ecology of insectivorous bats. Pp. 261–285 *in* T. H. Kunz, ed. *Ecology of bats*. Pienum Press, New York.
- Flannery, T. F. 1995. Mammals of the south-west Pacific & Moluccan Islands. Cornell University Press, Ithaca, New York.
- Flynn, D. F., M. Gogol-Prokurat, T. Nogeire, N. Molinari, B. T. Richers, B. B. Lin, et al. 2009. Loss of functional diversity under land use intensification across multiple taxa. *Ecol. Lett.* 12, 22–33.
- Fukuda, D., O. B. Tisen, K. Momose, and S. Sakai. 2009. Bat diversity in the vegetation mosaic around a lowland dipterocarp forest of Borneo. *Raffles Bullet. Zool* 57, 213–221.
- Gannon, W. L., and R. E. Sherwin. 2004. Are acoustic detectors a "silver bullet" for assessing habitat use by bats. Pp. 38–45 *in* R. M. Brigham, E. K. V. Kalko, G. Jones, S. Parsons and H. J. G. A. Limpens, eds. *Bat echolocation research: tools, techniques and analysis*. Bat Conservation International, Austin, TX.
- Garcia-Morales, R., E. I. Badano, and C. E. Moreno. 2013. Response of neotropical bat assemblages to human land use. *Conserv. Biol.* 27, 1096–1106.
- Gardner, T. A., J. Barlow, N. S. Sodhi, and C. A. Peres. 2010.
 A multi-region assessment of tropical forest biodiversity in a human-modified world. *Biol. Conserv.* 143, 2293–2300.

- Garonna, I., I. Fazey, M. E. Brown, and N. Pettorelli. 2009. Rapid primary productivity changes in one of the last coastal rainforests: the case of Kahua, Solomon Islands. *Environ. Conserv.* **36**, 253–260.
- Gasc, A., J. Sueur, S. Pavoine, R. Pellens, and P. Grandcolas. 2013. Biodiversity sampling using a global acoustic approach: contrasting sites with microendemics in New Caledonia. *PLoS ONE* **8**, e65311.
- Gorresen, P. M., A. C. Miles, C. M. Todd, F. J. Bonaccorso, and T. J. Weller. 2008. Assessing bat detectability and occupancy with multiple automated echolocation detectors. *J. Mammal.* **89**, 11–17.
- Hanspach, J., J. Fischer, K. Ikin, J. Stott, and B. S. Law. 2012. Using trait-based filtering as a predictive framework for conservation: a case study of bats on farms in southeastern Australia. *J. Appl. Ecol.* **49**, 842–850.
- Harvey, C. A., and J. A. G. Villalobos. 2007. Agroforestry systems conserve species-rich but modified assemblages of tropical birds and bats. *Biodivers. Conserv.* 16, 2257–2292.
- Hivu, D. O. 2013. The impact of smallholder cocoa production on rural livelihoods: a case study from the Solomon Islands.
 Master of AgriScience, Massey University, Palmerston North, New Zealand.
- Jones, G., and E. C. Teeling. 2006. The evolution of echolocation in bats. *Trends Ecol. Evol.* 21, 149–156.
- Jones, G., D. S. Jacobs, T. H. Kunz, M. R. Willig, and P. A. Racey. 2009. Carpe noctem: the importance of bats as bioindicators. *Endanger. Species Res.* 8, 93–115.
- Jones, K. E., J. A. Russ, A.-T. Bashta, Z. Bilhari, C. Catto, I. Csősz, et al. 2011. Indicator bats program: a system for the global acoustic monitoring of bats. Pp. 213–247 in B. Collen, N. Pettorelli, J. E. M. Ballie and S. M. Durant, eds. Biodiversity monitoring and conservation: bridging the gap between global commitment and local action. Oxford, UK, Wiley-Blackwell.
- Jung, K., and E. K. Kalko. 2011. Adaptability and vulnerability of high flying Neotropical aerial insectivorous bats to urbanization. *Divers. Distrib.* 17, 262–274.
- Jung, K., and C. G. Threlfall. 2016. Urbanisation and Its effects on bats a global meta-analysis. Pp. 13–33 *in* C. C. Voigt and T. Kingston, eds. *Bats in the anthropocene: conservation of bats in a changing world*. Springer International Publishing.
- Kaewtip, K., L. N. Tan, A. Alwan, and C. E. Taylor. 2013. A robust automatic bird phrase classifier using dynamic timewarping with prominent region identification. International Conference on Acoustics, Speech and Signal Processing (ICASSP), 2013 Vancouver, BC IEEE, 768–772.
- Kalcounis-Rueppell, M. C., V. Payne, S. Huff, and A. Boyko. 2007. Effects of wastewater treatment plant effluent on bat foraging ecology in an urban stream system. *Biol. Conserv.* 138, 120–130.
- Klein, A. M., I. Steffan-Dewenter, D. Buchori, and T. Tscharntke. 2002. Effects of land-use intensity in tropical

- agroforestry systems on coffee flower-visiting and trapnesting bees and wasps. *Conserv. Biol.* **16**, 1003–1014.
- Kunz, T. H., E. B. Arnett, W. P. Erickson, A. R. Hoar, G. D. Johnson, R. P. Larkin, et al. 2007. Ecological impacts of wind energy development on bats: questions, research needs, and hypotheses. *Front. Ecol. Environ.* 5, 315–324.
- Laurance, W. F. 1999. Reflections on the tropical deforestation crisis. *Biol. Conserv.* 91, 109–117.
- Lavery, T. H., A. D. Olds, J. M. Seddon, and L. K. P. Leung. 2016. The mammals of northern Melanesia: speciation, ecology, and biogeography. *Mamm. Rev.* 46, 60–76.
- Leary, T., and M. Pennay. 2011. Echolocation calls of eight microchiroptera from papua new guinea. Pp. 106–127 in B. Law, P. Eby, D. Lunney and L. Lumsden, eds. *The biology* and conservation of Australasian bats. Royal Zoological Society of New South Wales, Mosman, NSW, Australia.
- Leeney, R. H., D. Carslake, and S. H. Elwen. 2011. Using static acoustic monitoring to describe echolocation behaviour of Heaviside's dolphins (*Cephalorhynchus heavisidii*) in Namibia. *Aquat. Mamm* 37, 151–160.
- de Lima, R. F., M. Dallimer, P. W. Atkinson, and J. Barlow. 2012. Biodiversity and land-use change: understanding the complex responses of an endemic-rich bird assemblage. *Divers. Distrib.* **19**, 411–422.
- Loeb, S. C., C. J. Post, and S. T. Hall. 2009. Relationship between urbanization and bat community structure in national parks of the southeastern US. *Urban Ecosys.* 12, 197–214.
- MacSwiney, G., M. Cristina, F. M. Clarke, and P. A. Racey. 2008. What you see is not what you get: the role of ultrasonic detectors in increasing inventory completeness in Neotropical bat assemblages. *J. Appl. Ecol.* **45**, 1364–1371.
- Medellín, R. A., M. Equihua, and M. A. Amin. 2000. Bat diversity and abundance as indicators of disturbance in Neotropical rainforests. *Conserv. Biol.* 14, 1666–1675.
- Mertz, O. L. E., T. Birch-Thomsen, B. O. Elberling, S. Rothausen, T. B. Bruun, A. Reenberg, et al. 2012. Changes in shifting cultivation systems on small Pacific islands. *Geograp. J.* 178, 175–187.
- Murray, K. L., E. R. Britzke, and L. W. Robbins. 2001. Variation in search-phase calls of bats. *J. Mammal.* **82**, 728–737.
- Myers, N., R. A. Mittermeier, C. G. Mittermeier, G. A. Da Fonseca, and J. Kent. 2000. Biodiversity hotspots for conservation priorities. *Nature* 403, 853–858.
- Newbold, T., J. P. Scharlemann, S. H. Butchart, C. H. Şekercioğlu, R. Alkemade, H. Booth, et al. 2013. Ecological traits affect the response of tropical forest bird species to land-use intensity. *Proc. Biol. Sci.* **280**, 20122131.
- Norberg, U. M., and J. M. Rayner. 1987. Ecological morphology and flight in bats (Mammalia; Chiroptera): wing adaptations, flight performance, foraging strategy and echolocation. *Philos. Trans. R. Soc. Lond. B Biol. Sci.* 316, 335–427.

- Obrist, M. K. 1995. Flexible bat echolocation: the influence of individual, habitat and conspecifics on sonar signal design. *Behav. Ecol. Sociobiol.* **36**, 207–219.
- Pauku, R. L. 2009. Solomon Islands Forestry Outlook Study. Asia-Pacific Forestry Sector Outlook Study. Working Paper No. APFSOS II/WP/2009/31. FAO, Bangkok.
- de la Peña-Cuéllar, E., K. E. Stoner, L. D. Avila-Cabadilla, M. Martínez-Ramos, and A. Estrada. 2012. Phyllostomid bat assemblages in different successional stages of tropical rain forest in Chiapas, Mexico. *Biodivers. Conserv.* 21, 1381–1397.
- Perfecto, I., and R. Snelling. 1995. Biodiversity and the transformation of a tropical agroecosystem: ants in coffee plantations. *Ecol. Appl.* 5, 1084–1097.
- Perfecto, I., J. Vandermeer, P. Hanson, and V. Cartín. 1997. Arthropod biodiversity loss and the transformation of a tropical agro-ecosystem. *Biodivers. Conserv.* 6, 935–945.
- Phommexay, P., C. Satasook, P. Bates, M. Pearch, and S. Bumrungsri. 2011. The impact of rubber plantations on the diversity and activity of understorey insectivorous bats in southern Thailand. *Biodivers. Conserv.* **20**, 1441–1456.
- Presley, S. J., M. R. Willig, J. M. Wunderle, and L. N. Saldanha. 2008. Effects of reduced-impact logging and forest physiognomy on bat populations of lowland Amazonian forest. *J. Appl. Ecol.* **45**, 14–25.
- R Core Team. 2013. R: a language and environment for statistical computing. 3.0.1 ed. R Foundation for Statistical Computing, Vienna, Austria.
- Redgwell, R. D., J. M. Szewczak, G. Jones, and S. Parsons. 2009. Classification of echolocation calls from 14 species of bat by support vector machines and ensembles of neural networks. *Algorithms* **2**, 907–924.
- Russo, D., L. Cistrone, and G. Jones. 2007. Emergence time in forest bats: the influence of canopy closure. *Acta Oecol.* **31**, 119–126.
- Saldaña-Vázquez, R. A., and M. A. Munguía-Rosas. 2013. Lunar phobia in bats and its ecological correlates: a metaanalysis. *Mamm. Biol.* 78, 216–219.
- Schmitt, C.B., N.D. Burgess, L. Coad, A. Belokurov, C. Besançon, L. Boisrobert, et al. 2009. Global analysis of the protection status of the world's forests. Biological Conservation 142, 2122–2130.
- Simmons, N. B. 2005. Order chiroptera. Pp. 312–313 in D. E. Wilson and D. M. Reeder, eds. *Mammal species of the world: a taxonomic and geographic reference*. Smithsonian Institution Press, Washington, DC.
- Skalak, S. L., R. E. Sherwin, and R. M. Brigham. 2012. Sampling period, size and duration influence measures of bat species richness from acoustic surveys. *Methods Ecol. Evol.* **3**, 490–502.
- Stathopoulos, V., V. Zamora-Gutierrez, K. Jones, and M. Girolami. 2014. Bat Call Identification with Gaussian Process Multinomial Probit Regression and a Dynamic Time

- Warping Kernel. Proceedings of the Seventeenth International Conference on Artificial Intelligence and Statistics, 2014 Reykjavik, Iceland. 913–921.
- Threlfall, C., B. Law, T. Penman, and P. B. Banks. 2011. Ecological processes in urban landscapes: mechanisms influencing the distribution and activity of insectivorous bats. *Ecography* **34**, 814–826.
- Vaughan, T. A. 1970. Flight patterns and aerodynamics. Pp. 195–216 in W. A. Wimsatt, ed. Biology of bats 1. Academic Press, New York, USA.
- Vleut, I., S. I. Levy-Tacher, J. Galindo-González, W. F. de Boer, and N. Ramírez-Marcial. 2012. Tropical rain-forest matrix quality affects bat assemblage structure in secondary forest patches. J. Mammal. 93, 1469–1479.
- Walsh, A. L., R. M. R. Barclay, and G. F. McCracken. 2004. Designing bat-activity surveys for inventory and monitoring studies at local and regional scales. Pp. 157–165 in R.M. Brigham, E.K.V Kalko, G. Jones, S. Parsons and H.J.G.A. Limpens, eds. Bat Echolocation Research: tools, techniques and analysis. Bat Conservation International, Austin, Texas, USA.
- Walters, C. L., R. Freeman, A. Collen, C. Dietz, M. Brock Fenton, G. Jones, et al. 2012. A continental-scale tool for acoustic identification of European bats. J. Appl. Ecol. 49, 1064–1074.
- Watt, A. D., N. E. Stork, P. Eggleton, D. Srivastava, B. Bolton,
 T. B. Larsen, et al. 1997. Impact of forest loss and
 regeneration on insect abundance and diversity. Pp. 273–286
 in A. D. Watt, M. Funter and N. E. Stok, eds. Forests and
 insects. Chapman & Hall, London.

- Wickramasinghe, L. P., S. Harris, G. Jones, and N. Vaughan. 2003. Bat activity and species richness on organic and conventional farms: impact of agricultural intensification. vJ. Appl. Ecol. 40, 984–993.
- Williams-Guillén, K., and I. Perfecto. 2011. Ensemble composition and activity levels of insectivorous bats in response to management intensification in coffee agroforestry systems. *PLoS ONE* **6**, e16502.
- Wordley, C. F., E. K. Foui, D. Mudappa, M. Sankaran, and J. D. Altringham. 2014. Acoustic identification of bats in the southern Western Ghats, India. *Acta Chiropterol.* **16**, 213–222.

Supporting Information

Additional supporting information may be found online in the supporting information tab for this article.

- **Figure S1.** Results of the classification accuracy, including confusion tables for the five fold cross validation and confusion matrix.
- **Figure S2.** Classification thresholds from 40 to 80% and the percentage of calls classified to species level.
- **Figure S3.** Species accumulation curves for each habitat for the identified species only. Sample hours were used as effort and curves were drawn using the vegan package in R (Oksanen et al. 2016).
- **Figure S4.** Mean aspect ratio of bat assemblages across the different habitats (P > 0.05).